



The Southeast Coastal Ocean Observing Regional Association (SECOORA) collects and delivers critical data and information necessary to increase our understanding of our coasts and oceans along the shorelines of North Carolina, South Carolina, Georgia and Florida. Users, such as recreational beach goers, local, state and federal emergency responders,

coastal zone planners and more, use our information to provide necessary near real-time marine weather and related ocean data. SECOORA's goals include observing, tracking, predicting, managing, and adapting to changes in the southeastern US marine environment. We are taking action to improve safety, enhance our economy and protect our environment.



SECOORA is one of the eleven regional associations that partner with the Integrated Ocean Observing System,

US IOOS®. IOOS is a federal, regional and private-sector partnership committed to tracking, predicting, managing, and adapting to changes in our ocean, coastal and Great Lakes environment.



Integrated Ocean Observing System (IOOS) Association is a non-profit organization formed by the regional associations in support of the US IOOS. IOOS

Association works with the eleven regional associations, the US IOOS Program Office in NOAA and other partners to address the nation's coastal and ocean observing needs. SECOORA is an active member of the IOOS Association.

TABLE OF CONTENTS

Letter From the Executive Director	4
SECOORA by the Numbers	5
Training the Next Generation	7
2014 Special Projects	8
SECOORA Membership	10
Stay Connected	12





The Southeast Coastal Ocean Observing Regional Association (SECOORA) provides critical ocean and coastal data and information to meet the needs of the people who live and work along the shorelines of the Southeast. With an income of \$2,650,000 in 2014, SECOORA funded activities in North Carolina, South Carolina, Georgia and Florida that helped improve the Southeast's safety, economy and environment. SECOORA continued to sustain coastal and ocean observations throughout the region by funding the operation of eleven buoys, fifteen radar stations and ten coastal stations that collect ocean and coastal observations.

Sustained marine observations are necessary to understand and predict the workings of the coastal ocean and its ecosystems. These observations help save lives and support our growing coastal and ocean economy. As we report on SECOORA-by-the-numbers, it is important to remember the significant time, effort and funding necessary to keep the ocean observing equipment in the water and operating. Because of the leveraging provided by our observing system operators, we accomplish a lot with our available funding. We should all celebrate another year of sustained operations of the thirty-six stations that comprise the SECOORA observing system.

Another important milestone this year is a new partnership to diversify our funding sources. This year we embarked on an effort to leverage private sector support for charitable causes. In partnership with Amazon, SECOORA is participating in the AmazonSmile program. By shopping via AmazonSmile, and designating SECOORA as your charitable organization, Amazon will donate 0.5% of your purchase to SECOORA. You can help raise money for SECOORA by shopping AmazonSmile! All proceeds from this program will be dedicated to creating opportunities for students to develop ocean science and technology skills.

With the help of our Board, members, principal investigators, partners, stakeholders, US IOOS and dedicated staff we have strengthened our organization and expanded our impact. I would like to thank all of our partners and stakeholders who make what we do possible. Please visit our website, www.secoora.org, for more

information on how you can become more involved with SECOORA.

DEBRA HERNANDEZEXECUTIVE DIRECTOR
www.secoora.org

SECOORA | 岩 NUMBERS | ‰

45
SECOORA
MEMBERS

143,478
WEBSITE
PAGEVIEWS
30%
FROM 2013

\$1,306
INVESTMENT E
COASTLINE MILE
COASTLINE MILE
COASTLINE MILE SOURCE: US

17 PRINCIPAL INVESTIGATORS



32,273
MAN-HOURS
SUPPORTED BY
SECOORA
FUNDING

CENSUS BUREAU, 2012



15
HF RADARS

MODELING PROJECTS

9.7
MILLION
WEBPAGE VIEWS OF SECOORA
DATA AND INFORMATION ON
WWW.NBDC.NOAA.GOV

749
MILLION
OBSERVATIONS
SERVED ANNUALLY ON
WWW.SECOORA.ORG/MAPS
47% ARE NON-FEDERAL
OBSERVATIONS

189,615
SOUTHEAST
SQUARE MILES OF
OCEAN
TO OBSERVE



TRAINING THE NEXT GENERATION

Through education opportunities, SECOORA is supporting the Southeast's growing ocean economy. Many of SECOORA's members are institutions of higher learning whose primary mission is to inspire and educate future generations. SECOORA coordinates with these institutions to engage students in ocean observing. The goal is to teach valuable skills and tools that can be applied to the workforce.

In collaboration with member universities, NOAA, and US IOOS, SECOORA provides a chance for students to gain hands-on experience in the field. We strive to supply young individuals with the knowledge necessary to understand they are the future of our economy. Below is a snapshot of education and outreach efforts:

- Science festivals
- · Graduate student partnerships
- · Intern projects

This year we successfully partnered with NOAA Education Partnership Program. The program is an annual competition that matches interns with projects. We hosted Pedro Matos-Llavona from the University of Puerto Rico at Mayagüez. Pedro spent his summer interning at University of South Florida (USF) and Florida Gulf Coast University (FGCU). Half of Pedro's time was spent analyzing data under the mentorship of Felix Jose at FGCU. For the second part of his internship, Pedro planned a research cruise on the R/V Bellows. He assisted in the process of recovering and analyzing ocean data under the mentorship of Jay Law, USF real-time Coastal Ocean Monitoring and Prediction System Research Associate. SECOORA and partners provided Pedro the chance to work with real data and instruments, strengthening his skill set and cultivating another ambassador of NOAA, IOOS and SECOORA in the process.



SECOORA invites you to help us fund more student opportunities by utilizing AmazonSmile when you shop. See page 12 for more information.







SECOORA participated in the St.

Petersburg Science Festival and taught
the public the importance of ocean
observing off the coast of Tampa Bay, FL.

www.secoora.org/node/458

Image Credit: Abbey Wakely, SECOORA





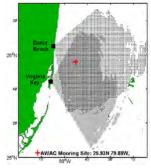
Vembu Subramanian, SECOORA RCOOS Manager, educating children in middle and high school about real-world applications of Geographic Information Systems during national GIS Day.

www.secoora.org/node/466

Image Credit: Abbey Wakely, SECOORA

SPECIAL PROJECTS

INCREASING AVAILABLE WAVE DATA



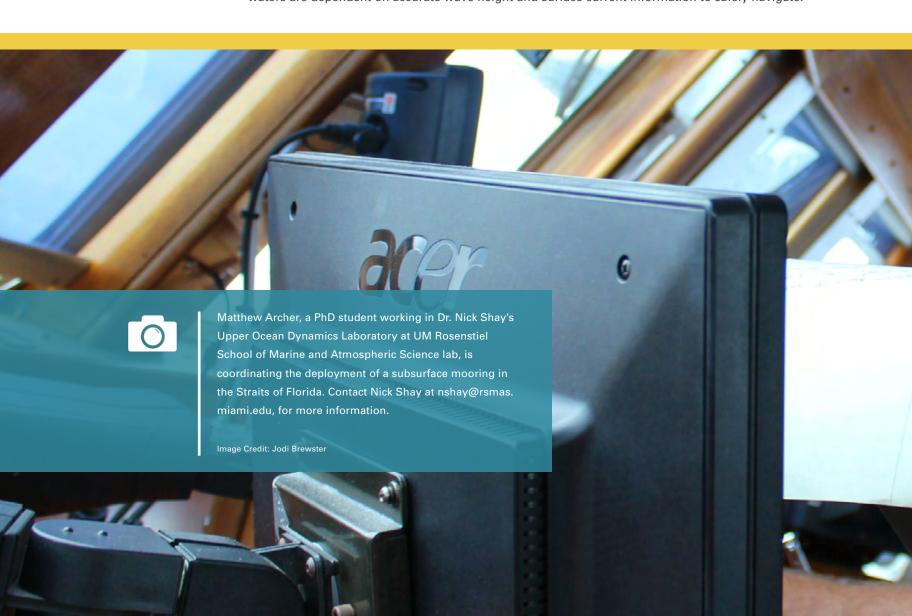
Pictured above is the HF radar footprint off the coast of Miami, FL. If the WHARF project is successful, wave data would be available throughout the overlapping radar footprint as opposed to a single location.

Image Credit: UM RSMAS

One of the major consumers of coastal ocean observations is the National Weather Service (NWS). NWS forecasters need real-time coastal and ocean data and information to make accurate marine weather forecasts. Waves and currents are key parameters of these forecasts, but in many areas in the Southeast region there is either none or very limited wave data available to support marine forecasting. To address this issue, SECOORA funded the Wave Heights And Currents in the Florida Straits (WHARF) project. WHARF is intended to provide a quality control index for the extraction of real-time significant waveheight using high frequency radars (HF radars).

As shown in the diagram to the left, HF radar systems provide data over a broad area of the coastal ocean. The overall goal of WHARF is to evaluate and prove HF radars can be used to provide near real-time wave data, in addition to the surface current data, without having to deploy expensive new equipment.

NWS forecasters will use WHARF results to improve marine forecasts of waves and currents across the Florida Straits, which holds one of the fastest moving currents in the world. The WHARF project could increase coverage areas where wave data is currently unavailable. Those that play or work in these waters are dependent on accurate wave height and surface current information to safely navigate.



IMPROVING ACCESS TO HISTORICAL OCEAN DATA




Each year SECOORA funds special projects that are driven by stakeholder needs and this year we focused on fisheries managers. Fisheries managers rely on surveys of fish health and abundance to determine fishing limitations. Trends in biological data are not always effectively linked to the trends in physical oceanographic data and information. SECOORA is improving access to historical physical oceanographic data to help fisheries managers better understand the connections between the physical and biological data.

Second Creek Consulting in partnership with University of South Carolina software engineers developed the Climatology Tool that aims to address the need to access historical data. The tool allows users to view and analyze trends in temperature and salinity in both time and space. A key feature of this user application is the ability to access historical temperature and salinity data from select SECOORA buoys. Another feature includes graphing modeled temperature and salinity data.

The modeled data is from the South Atlantic Bight and Gulf of Mexico forecasting model operated by researchers at North Carolina State University. Scientists studying fish stocks now have improved access to physical oceanographic data, which can potentially result in better understanding of changes in fish health and abundance.

Explore the Climatology Tool at www.secoora.org/data/secooraclimatologyproduct



SECOORA MEMBERSHIP

THANK YOU MEMBERS

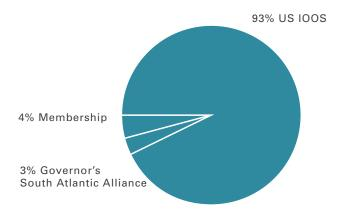
SECOORA is composed of diverse organizations that support and use the Southeast's regional coastal ocean observing system. With our members, SECOORA is able to build and maintain its observing enterprise. Members guide SECOORA activities by determining our funding priorities, participating in product development activities, increasing our understanding of coastal waters, ensuring the longevity of our observing network and more. Thank you for your support in 2014; we look forward to continuing our partnership in the coming year.

JOIN SECOORA TODAY

SECOORA members are invaluable contributors to our enterprise. Join SECOORA! Please contact Debra Hernandez, SECOORA Executive Director, at 843.906.8686 or debra@secoora.org, if you would like to become a member.

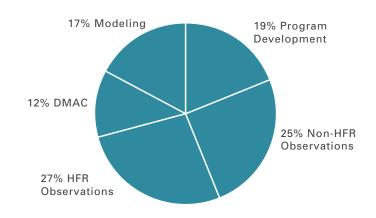
FINANCIALS

1NCOME \$2,650,000



EXPENSES

\$2,600,000



SECOORA BOARD OF DIRECTORS

Conrad C. Lautenbacher, GeoOptics Chairman

Rick DeVoe, South Carolina Sea Grant Consortium Vice-Chairman

Jim Nelson, University of Georgia Skidaway Institute of Oceanography Secretary

Peter Hamilton, Leidos Corporation Treasurer

Richard Dodge, Nova Southeastern University Member At Large

George Voulgaris, University of South Carolina College of Arts and Sciences

Kathleen O'Keife, Florida Fish and Wildlife Research Institute

Lisa Adams, Kennesaw State University

Lynn Leonard, University of North Carolina Wilmington

Mitch Roffer, Roffer's Ocean Fishing Forecasting Service, Inc.

Nick Shay, University of Miami Rosenstiel School of Marine and Atmospheric Science

Roger Pugliese, South Atlantic Fishery Management Council

Ruoying He, North Carolina State University

Steve Woll, WeatherFlow

Tim Short, SRI International

William Hogarth, Florida Institute of Oceanography

SECOORA MEMBERS

INSTITUTIONAL MEMBERS

Coastal Carolina University School of Coastal and Marine Systems Science

Duke University Marine Laboratory

East Carolina University

Florida Atlantic University- SeaTech

Florida Fish and Wildlife Research Institute

Florida Gulf Coast University

Florida Institute of Oceanography

Florida Institute of Technology

Florida International University- SEAS

Florida State University

GeoOptics

Georgia Aquarium

Harbor Branch Oceanographic Institute- FAU

Indian River State College

Jacksonville University Marine Science Research Institute

Kennesaw State University

Leidos Corporation

Liquid Robotics, Inc.

Lockheed Martin Transportation and Security Solutions

North Carolina State University

Nova Southeastern University

Roffer's Ocean Fishing Forecasting Service, Inc

South Atlantic Fishery Management Council

South Carolina Sea Grant Consortium

SRI International

SCDNR Marine Resources Division

University of Central Florida

University of Florida

University of Georgia Skidaway Institute of Oceanography

University of North Carolina at Chapel Hill

University of North Carolina Wilmington

University of South Carolina Arnold School of Public Health

University of South Carolina College of Arts and Sciences

University of South Florida

WeatherFlow

AFFILIATE MEMBERS

NOAA AOML

NOAA Ocean Acidification Program

SECART

Southeast, Gulf of Mexico, and Caribbean Region of the Office of National Marine Sanctuaries

US Geologic Survey

SUSTAINING MEMBERS

University of Miami Rosenstiel School of Marine and Atmospheric Science

INDIVIDUAL MEMBERS

NortekUSA

OTT Hydromet

RDSea Internationa

Teledyne Instruments

Image Credit: Pedro Matos-Llavona

11

STAY CONNECTED www.secoora.org



VISIT OUR WEBSITE



SECOORA's website is dedicated to providing the information you need to increase your understanding of the Southeast's coast and oceans. Explore our website, www.secoora.org, or social media outlets today to learn more.

- www.facebook.com/secoora
- www.twitter.com/secoora

DONATE TO SECOORA

In 2015, SECOORA hopes to generate additional funding to be used to educate students and the public about coastal ocean observing activities in the Southeast. Next time you shop, consider shopping AmazonSmile. The AmazonSmile Foundation will donate a percentage of the purchase price to SECOORA!

